

# VIỆT NAM BAC LIEU

### NDPBA PROVINCE PROFILE



©2019 Pacific Disaster Center

#### PROVINCE PROFILE

# VIỆT NAM BAC LIEU

#### CAPITAL: BẠC LIÊU

Area: 2,544 km<sup>2</sup>

Bac Lieu is a coastal province located in the southern part of the Mekong Delta with mostly lowland terrain and many large irrigated canals. Prominent provincial economic activities include rice farming, fishing, food processing, and clothing manufacturing. Viet Nam's largest wind power farm is recently built off shore of the Bac Lieu province, which has also become an tourism attraction. Bac Lieu is home to many ethnic Khmer people, the province is well known for its traditional folk music of Vong Co.

# RISK AND VULNERABILITY COMPONENT SCORE



MULTI-HAZARD RISK - low Score: 0.424 • Rank: 50/63



RESILIENCE (R) - high Score: 0.538 • Rank: 27/63



MULTI-HAZARD EXPOSURE - low Score: 0.349 • Rank: 48/63



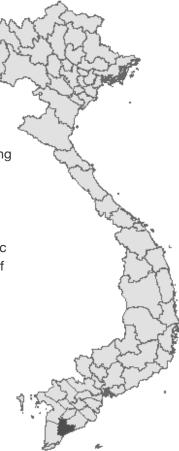
VULNERABILITY (V) - low Score: 0.4 • Rank: 44/63



2

COPING CAPACITY (CC) - moderate Score: 0.476 • Rank: 35/63

\*For more information on data and components please visit: https://bit.ly/2LqVoUO





Population (2017) 948,284



Population in Poverty 8.4%



Illiterate population 5.9%



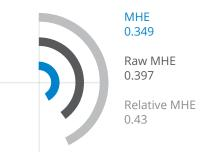
Access to improved water 99.7%



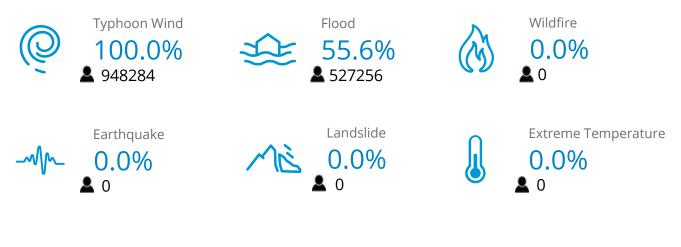
Average life expectancy 74.30 years



RANK: 48 / 63 PROVINCES SCORE: 0.349



#### ESTIMATED POPULATION EXPOSED TO EACH HAZARD:





#### PROVINCE PROFILE



## VULNERABILITY (V)

# RANK: 44 / 63 PROVINCES SCORE: 0.4

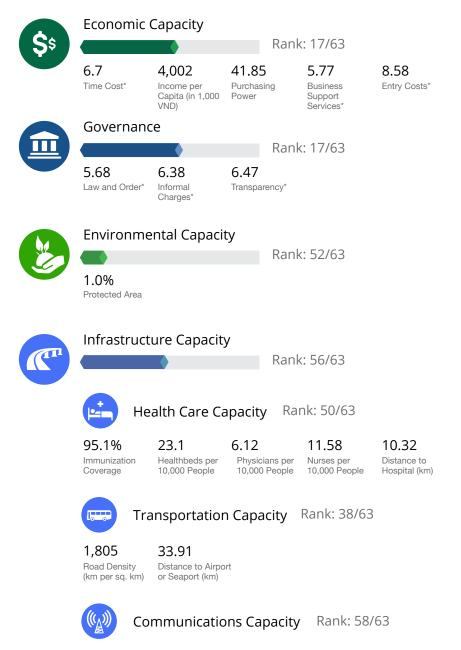
Vulnerability in Bac Lieu is primarily driven by Gender Inequality and Information Access Vulnerability. The bar chart indicates the socioeconomic themes contributing to the province's overall Vulnerability score.

	Environmental Stress Rank: 52/63								
	3.0% Forest Change	0% 21.58							
	Vulnerable Health Status								
				Rank: 22/63					
	74.3 Life Expectancy (years)	12.1 Infant Mortality Rate (per 1,000 live births)	9.39 Acute Malnu (Childr		73.7 Tuberculosis Incidence (per 100,000 persons)	2.74 Malaria Prevalance (per 100,000 persons)	<b>273.1</b> HIV Prevalance (per 100,000 persons)		
	Clean Water Vulnerability								
	Rank: 43/63								
	99.7%54.0%HouseholdsHouseholds withwith Safe WaterHygienic ToiletAccessAccess								
	Information Access Vulnerability								
	Rank: 17/63								
	5.9% Adult Illiteracy Rate	82.3% School Attendance Rate	91.0% Househo without In	lds l	3.0% Housholds without TV				
	Economic Constraints								
				Rank: 52/63					
	<b>38.2</b> Economic Dependency Ratio	8.4% Poverty							
	Gender Inequality								
ÇQ,				Rank: 21/63					
	0.25 Income Inequality*	<b>0.16</b> F M School Enrollment Rate*		*Values closer to 1 represent greater gender parity.					
	Population Pressures								
					Rank: 33/63				
	<b>0.9%</b> Average Annual Population Change	<b>1.2%</b> Average Annual Urban Population Change	<b>6.3%</b> Net Migra Rate	ation					

### **COPING CAPACITY (CC)**

RANK: 35 / 63 PROVINCES SCORE: 0.476

Bac Lieu exhibits weaker Coping Capacity in the areas of Communications Capacity and Health Care Capacity. The bar chart indicates the socioeconomic themes contributing to the province's overall Coping Capacity score.



\*Values represent a sub-index score where 1 is considered low (poor) and 10 is considered high (good).

Households with Phone Access (Landline/Mobile)



## **RESILIENCE (R)**

RANK: 27 / 63 PROVINCES SCORE: 0.538

Bac Lieu's score and ranking are due to low Vulnerability combined with moderate Coping Capacity scores.

Below are the four thematic areas with the weakest relative scores:











Information Access Vulnerability





Health Care Capacity

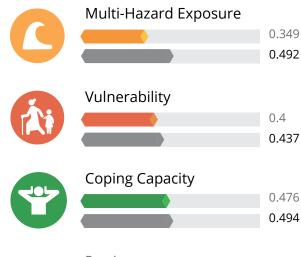



## **MULTI-HAZARD RISK**

50/63 Rank within provinces Score: 0.424

Bac Lieu's score and ranking are due to low Multi-hazard exposure combined with low Vulnerability and moderate Coping Capacity scores.

#### Multi-hazard risk component scores compared to overall average country scores:





Province score Country score

Inequality