

# TRINIDAD AND TOBAGO

# NDPBA MUNICIPALITIES PROFILE



©2020 Pacific Disaster Center

# TRINIDAD AND TOBAGO PRINCES TOWN

#### **CAPITAL: PRINCES TOWN**

#### Area: 620 km<sup>2</sup>

Situated in south central Trinidad, the Regional Corporation of Princes Town is the fourth largest and fifth most populous municipality/regional corporation in the country. Princes Town is bordered by Couva-Tabaquite-Talparo to the north, Mayaro-Rio Claro to the east, the Columbus Channel to the south, and Penal-Debe and San Fernando to the west. Geographic features include large expanses of arable land and sizeable coastline where the southern border meets the ocean. Land use is predominantly agricultural production and forestry. Primary economic drivers are commercial activities, including wholesale and retail, agriculture, construction, and fishing.



#### **RISK AND VULNERABILITY** COMPONENT SCORE



MULTI-HAZARD RISK (MHR) - Moderate Score: 0.502 • Rank: 7/15

Score: 0

**RESILIENCE (R) - Very Low** Score: 0.455 • Rank: 13/15



MULTI-HAZARD EXPOSURE (MHE) - Low Score: 0.416 • Rank: 10/15



VULNERABILITY (V) - High Score: 0.521 • Rank: 4/15



COPING CAPACITY (CC) - Very Low Score: 0.431 • Rank: 14/15

\*For more information on data and components please visit: https://bit.ly/2LqVoUO



Population (2011 Census) 102,375

Con not



Population in Poverty **30.0%** 

Population with less than a secondary education

32.6%



Access to improved water

#### 94.8% households



Infant mortality rate (per 1,000 live births)

64

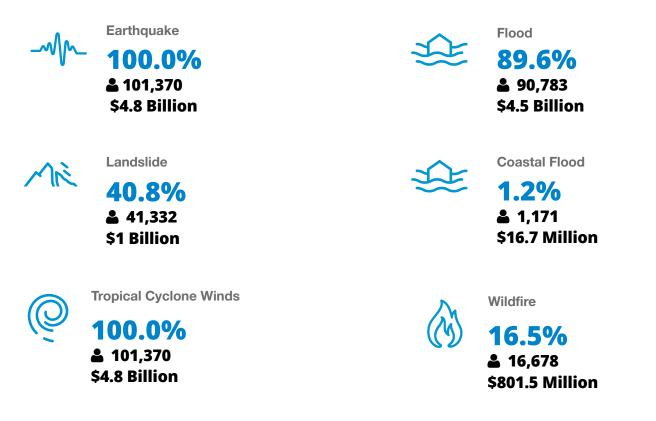
90 PDC Global



RANK: 10 / 15 MUNICIPALITIES SCORE: 0.416



#### **ESTIMATED POPULATION AND CAPITAL EXPOSED TO EACH HAZARD:**





# VULNERABILITY (V)

#### **RANK: 4 / 15 MUNICIPALITIES ASSESSED** SCORE: 0.521

Vulnerability in Princes Town is primarily driven by Clean Water Access Vulnerability and Gender Inequality. The bar charts indicate the socioeconomic themes contributing to the overall Vulnerability score.



#### **Environmental Stress**

0.4% Households affected by deforestation

32% Households affected by drainage issues

13.5% 1.39% Households Households affected by affected by flooding sewage issues

1

SCORE: 0.554

SCORE: 0.480

SCORE: 0.565

20.6%

with radio

Households

9.9% Households affected by soil erosion

1.7% Households waste issues

3.4% Households affected by solid affected by wastewater issues

**RANK: 5/15 MUNICIPALITIES ASSESSED** 

RANK: 3/15 MUNICIPALITIES ASSESSED

1.7% Households affected by water contamination

Vulnerable	Health Status
------------	---------------

20.8% Persons with chronic illness

64.3 Infant mortality rate (per 1k live births)

3.9% Persons with long-standing disability

1

1

-	1.76
Population in collective living	Chikunguny cases per 1
quarters	

0.29 ya Dengue cases 0k per 10k

3.61 Zika cases per 10k

Leptospirosis cases per 10k

1.37



#### **Clean Water Vulnerability**

SCORE: 0.611 RANK: 6/15 MUNICIPALITIES ASSESSED

94.8% Households with access to improved water

#### 16.4%

Households with inadequate toilet facilities

#### Information Access Vulnerability

32.6% Population with less than secondary education

8.3% 74.2% Households Households with with no Internet no TV

1

### **Economic Constraints**





40.3 Age dependency ratio


11.1% 48.5% need

30.0% Population with Poverty rate unmet housing

1 SCORE: 0.469 RANK: 9/15 MUNICIPALITIES ASSESSED

**RANK: 5/15 MUNICIPALITIES ASSESSED** 

Households with no vehicle



1

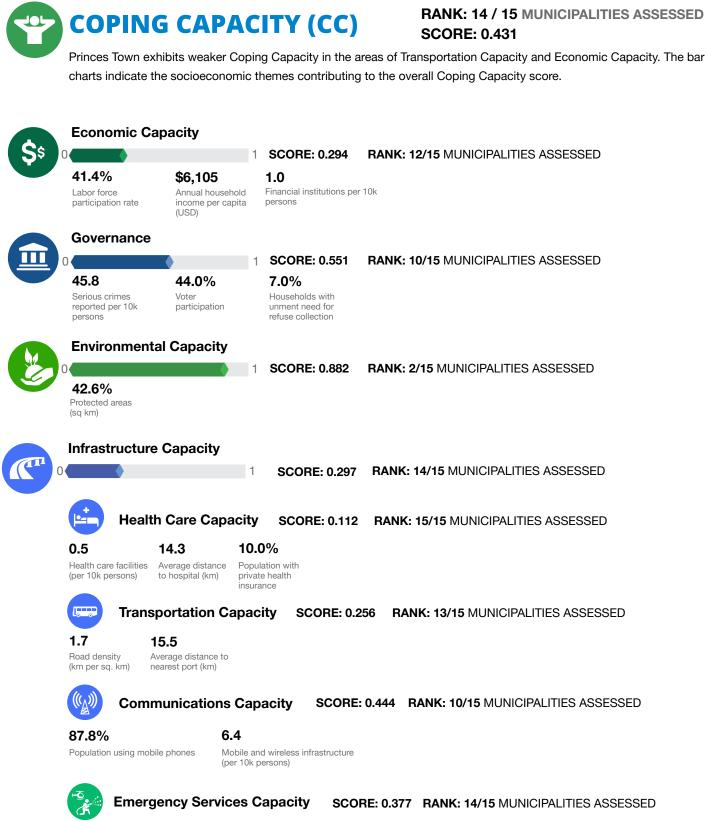


#### **Population Pressures**

1.0% 13.1 Net migration rate

SCORE: 0.378 RANK: 10/15 MUNICIPALITIES ASSESSED

Average annual population change



Emergency shelters (per 10k persons)

2.7

94

6.6



# **RESILIENCE (R)**

RANK: 13 / 15 MUNICIPALITIES ASSESSED SCORE: 0.455

Princes Town's score and ranking are due to High Vulnerability combined with Very Low Coping Capacity scores.

#### Below are the four thematic areas with the weakest relative scores:





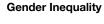






Economic Capacity

Clean Water Access Vulnerability



Transportation Capacity



# HAZARD-SPECIFIC RISK (HSR)

Earthquake	RANK: 4 / 15 MUNICIPALITIES ASSESSED SCORE: 0.378
Coastal Flood	RANK: 14 / 15 MUNICIPALITIES ASSESSED SCORE: 0.014
Flood	RANK: 7 / 15 MUNICIPALITIES ASSESSED SCORE: 0.282
Landslide	RANK: 8 / 15 MUNICIPALITIES ASSESSED SCORE: 0.157
Wildfire	RANK: 7 / 15 MUNICIPALITIES ASSESSED SCORE: 0.162
Tropical Cyclone Winds	S RANK: 4 / 15 MUNICIPALITIES ASSESSED SCORE: 0.378



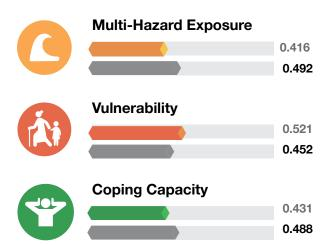
# MULTI-HAZARD RISK (MHR)

7 / 15 RANK WITHIN MUNICIPALITIES Score: 0.502

Princes Town's score and ranking are due to Low Multi-hazard Exposure combined with High Vulnerability and Very Low Coping Capacity scores.

PRINCES TOWN SCORE

Multi-hazard risk component scores compared to overall average country scores:



## **PRINCES TOWN RECOMMENDATIONS**



#### **Clean Water Access Vulnerability**

Princes Town has the 6th highest overall Clean Water Access Vulnerability, with over 16% of households lacking adequate Toilet Facilities, and 5% without access to an Improved Water Source. Prioritize investments to improve clean water and sanitation infrastructure and delivery systems in underserved areas. Given the prevalence of flood and landslide hazards in the municipality, institute measures to protect water supplies and reduce the risk to public health from untreated sewage. Strengthen collaboration between government and nongovernmental partners and social service agencies to address clean water and sanitation issues resulting from squatter settlements and the related potential health and environmental impacts.

# Ge

#### **Gender Inequality**

Princes Town ranks 5th for overall Gender Inequality, driven by disparities related to Female to Male Labor Ratio. Promote workforce opportunities for women that include quality, affordable childcare to boost economic participation and reduce economic dependency. Institutionalize policies that promote workforce equality and reduce the wage gap.

# **PRINCES TOWN RECOMMENDATIONS**



#### **Transportation Capacity**

Princes Town has the 3rd lowest Transportation Capacity score in the country, driven by the 3rd lowest Road Density and the 3rd greatest Distance to a Port Facility. The municipality is one of the largest in the country, and heavily forested. Limited transportation networks can constrain disaster response and recovery activities, inhibiting evacuation, delaying assessment of damage and losses, and preventing the timely distribution of relief supplies. Expand transportation infrastructure, particularly in rural areas, to improve access and service delivery. Protect new infrastructure investments through the application of risk reduction measures to reduce hazard impacts (e.g., landslides and flooding).

#### **Economic Capacity**

Princes Town has the 2nd lowest Labor Force Participation Rate in the country. It also has the 2nd highest incidence of poverty, with 30% of the population living below the poverty line. The municipality's economy, once anchored by the sugar industry, is still largely agricultural, yet re-cultivation of large tracts of land has been slow. Numerous squatter settlements have arisen on what was once sugar cane land. Princes Town has identified several potential development opportunities to increase economic capacity, including agro processing, fishing and fish processing, tourism, light manufacturing and expansion of commercial activity. To support economic transition and growth, strengthen the local workforce and small businesses through the provision of vocational, technical, and entrepreneurial training opportunities.

Increase access to financing and support structures (e.g. microfinance services and loans) for farmers, small business owners and household enterprises to expand production and marketability of goods and produce. Increase investment in affordable housing development and boost financial assistance and social service programs to help those in squatter settlements transition to formal housing.

98



**Better solutions.** Fewer disasters.

# Scher

**1305 N Holopono Street** Suite 2, Kihei, HI 96753

P: (808) 891-0525 F: (808) 891-0526



@PDC\_Global

/PDCGlobal



www.pdc.prg

