

THE PHILIPPINES

### **NDPBA PROVINCE PROFILE**



©2021 Pacific Disaster Center

# THE PHILIPPINES

#### **CAPITAL: CITY OF TACLOBAN**

#### Area: 6,335 km<sup>2</sup>

Leyte is a province in the Philippines located in the Eastern Visayas region, occupying the northern three-quarters of Leyte Island. Leyte is situated west of Samar Island, north of Southern Leyte and south of Biliran. To the west across the Camotes Sea is the province of Cebu. Leyte is also known as the site of the largest naval battle in modern history, the Battle of Leyte Gulf, which took place during the Second World War. It is especially prone to Typhoons due to it geographically faces the Pacific Ocean. The economy of Leyte is a mixed agriculture, fishing, industrial, ene gy and mining.



#### **RISK AND VULNERABILITY** COMPONENT SCORE



MULTI-HAZARD RISK (MHR) - Very High Score: 0.587 • Rank: 4/84

**RESILIENCE (R) - Low** Score: 0.535 • Rank: 59/84



MULTI-HAZARD EXPOSURE (MHE) - Very High Score: 0.831 • Rank: 5/84



VULNERABILITY (V) - High Score: 0.468 • Rank: 32/84



COPING CAPACITY (CC) - Low Score: 0.538 • Rank: 55/84

\*For more information on data and components please visit: https://bit.ly/2LqVoUO



Population (2018) 1,875,597



Population in Poverty 21.9%

Literate population 97.2%



Access to improved water 94.3%

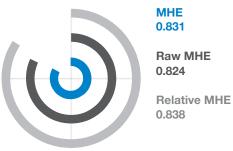


Average life expectancy

68.5 years

## MULTI-HAZARD EXPOSURE (MHE)

RANK: 5 / 84 PROVINCES SCORE: 0.831



#### **ESTIMATED POPULATION AND CAPITAL EXPOSED TO EACH HAZARD:**



88%

**Earthquake** 

1,643,929\$9.5 Billion



72%

Flood

**1**,342,473 \$9 Billion



Landslide

**11% 2**12.683

\$903.9 Million



**45% a** 837,127 \$4.8 Billion

Drought



Storm Surge

**30% 555,727** \$3.2 Billion 

 Tsunami

 <1%</td>

 ▲ 10,720

 \$54 Million

 Liquefacton

 56%

 ▲ 1,050,588

 \$6.5 Billion

 Volcano

 <1%</td>

 × 7,534

 \$36.5 Million

 Wildfire

 8%

144,545\$1.2 Billion



Typhoon Winds

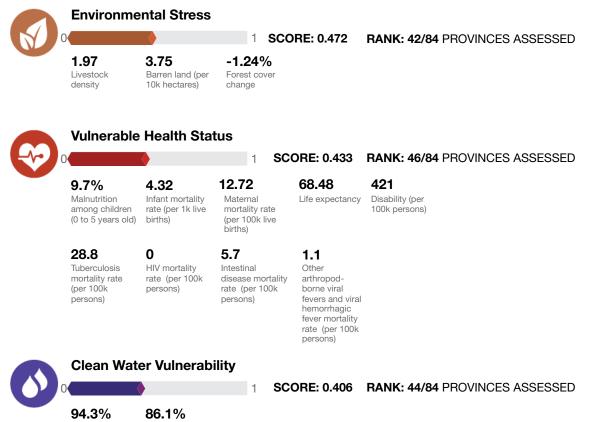
**100% a** 1,874,452
\$10.9 Billion



## VULNERABILITY (V)

#### **RANK: 32 / 84 PROVINCES ASSESSED SCORE: 0.468**

Vulnerability in Leyte is primarily driven by Gender Inequality and Economic Constraints. The bar chart indicates the socioeconomic themes contributing to the province's overall Vulnerability score.



Households with improved safe water source

Households with sanitary toilet facility

#### Information Access Vulnerability

1 **SCORE: 0.5** 5.01% 52.37% Internet Access Households

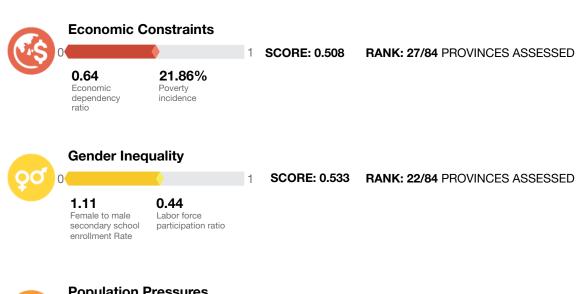
with radio

RANK: 34/84 PROVINCES ASSESSED 59.48%

97.21% Literacy rate (age 10 and older)

117.33% Gross primary school enrollment rate

Households with television





#### **Population Pressures**

#### SCORE: 0.426 RANK: 37/84 PROVINCES ASSESSED

1.78 Population growth rate (2010-2015)

6.41 Average annual urban population growth rate

Informal settlers

1.8%

1



## **COPING CAPACITY (CC)**

#### RANK: 55 / 84 PROVINCES ASSESSED SCORE: 0.538

Leyte exhibits weaker Coping Capacity in the areas of Emergency Services Capacity and Economic Capacity. The bar chart indicates the socioeconomic themes contributing to the province's overall Coping Capacity score.

	Economic Capacity					
<b>Ş</b> \$			1	SCORE: 0.409	RANK: 73/84 PROVINCES ASSESSED	
	0.88	<b>59.04</b> %		1166.66		
	Purchasing power of the peso	Labor force participation rate		Local government annua regular income per capita (Philippine Peso)		
	Governance					
	0		1	SCORE: 0.737	RANK: 11/84 PROVINCES ASSESSED	
	<b>86.4</b> %	3.94		<b>19.35</b> %		
	Voter participation	Organized		Garbage pickup		



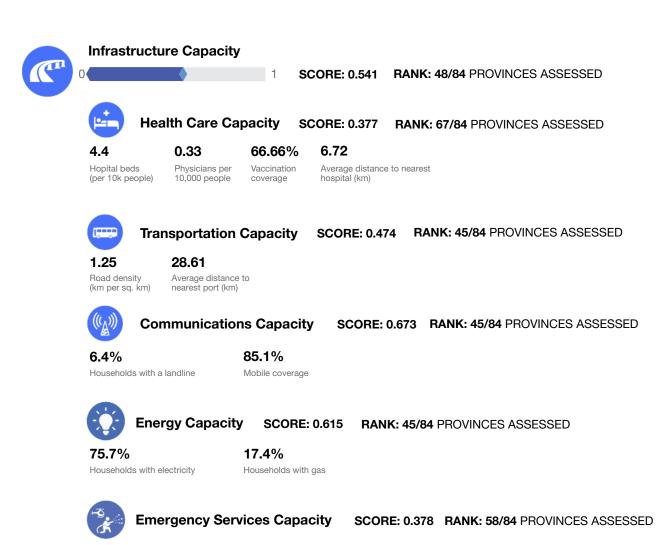
#### **Environmental Capacity**

**1.47** Protected areas (per 1k ha)

**9.1%** Forest reserves

violence (per 100k persons)

1 SCORE: 0.323 RANK: 53/84 PROVINCES ASSESSED



**0.56** Evacuation centers (per 100k persons) **2.07** Fire Stations (per 100k persons) **4.15** Fire Trucks (per 100k persons)



**RESILIENCE (R)** 

RANK: 59 / 84 PROVINCES ASSESSED SCORE: 0.535

Leyte's score and ranking are due to High Vulnerability combined with Low Coping Capacity scores.

#### Below are the four thematic areas with the weakest relative scores:





Economic

Constraints



Emergency Services Capacity



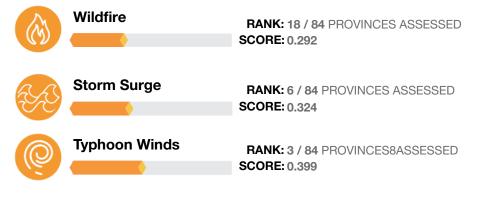


0

## HAZARD-SPECIFIC RISK (HSR)

Earthquake	RANK: 20 / 84 PROVINCES ASSESSED SCORE: 0.332
Tsunami	RANK: 13 / 84 PROVINCES ASSESSED SCORE: 0.163
Flood	RANK: 3 / 84 PROVINCES ASSESSED SCORE: 0.363
	RANK: 10 / 84 PROVINCES ASSESSED SCORE: 0.308
Landslide	RANK: 16 / 84 PROVINCES ASSESSED SCORE: 0.281
Volcano	RANK: 25 / 84 PROVINCES ASSESSED SCORE: 0.144
Drought	RANK: 26 / 84 PROVINCES ASSESSED SCORE: 0.314

#### (HAZARD-SPECIFIC RISK CONTINUED)

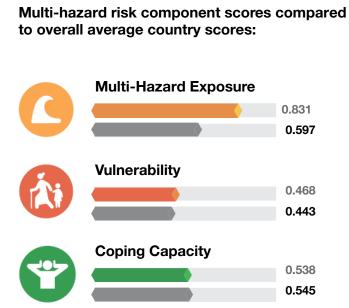




## MULTI-HAZARD RISK (MHR)

4 / 84 RANK WITHIN PROVINCES Score: 0.587

Leyte's score and ranking are due to Very High Multi-hazard exposure combined with High Vulnerability and Low Coping Capacity scores.





## **LEYTE RECOMMENDATIONS**

#### **Gender Inequality**

- Continue efforts to monitor and reduce gender-based discrimination and bias. Focus efforts on enforcing equal employment opportunities and empowering women to continue their education. Build upon existing accomplishments, including the work related to the UN Sustainable Development Goals.
- Actively engage women and other marginalized groups in disaster management and community plans. Provide equal opportunities throughout society to reduce disparities and incorporate feedback mechanisms into policies and programs to ensure effective implementation.



#### **Economic Constraints**

- In Leyte, economic constraints are a major driver of vulnerability. Continue to work with local stakeholders and diverse partners to stimulate economic growth. Expand public assistance where possible to increase the availability of resources and options for low income individuals.
- Gender inequality is another major driver of vulnerability in Leyte. Empower women to join the workforce and promote equal opportunity job growth. Invest in small and local businesses, especially in rural and remote areas.



#### **Emergency Services Capacity**

- In Leyte, there are 0.56 evacuation shelters per 100,000 persons, which is the 7th lowest in the Philippines. Continue work with partners such as the Philippines Red Cross to expand and enhance emergency service capacity. Increase the number of evacuation centers, fi e stations and fi e trucks to serve the population and increase emergency service capacity.
- Continue to support evidence-based preparedness and response coordination, including the
  provision of emergency equipment and supplies. Additionally, increase efforts to have a central
  database that makes sub-national data on disaster management capabilities and resources
  more accessible. Increasing transparency through sharing data will ensure efficient and e fective
  coordination at all levels of government, as well as with partners.

# 4

#### **Economic Capacity**

- Leyte ranked 73rd out of the 84 territories in economic capacity. The labor force
  participation rate in Leyte is 59.91%, the 14th lowest rate in the Philippines. Continue to
  encourage programs that diversify the economy in Leyte to generate public revenue and
  create new job opportunities. Pursue policies that balance inflation rates and c eate equal
  opportunities for employment.
- Stimulate economic growth by creating policies that promote competition, private sector investment and attract industries that create higher paying jobs.



Better solutions. Fewer disasters.

Scifer world.

1305 N Holopono Street Suite 2, Kihei, HI 9675 3 P: (808) 891-0525 F: (808) 891-0526



bal

/PDCGlobal





